

UNIVERSITY OF CAMBRIDGE INTERNATIONAL EXAMINATIONS International General Certificate of Secondary Education

IS ANNIHATION CONN

GEOGRAPHY

May/June 2009

0460/04

Paper 4 Alternative to Coursework **INSERT**

1 hour 30 minutes

READ THESE INSTRUCTIONS FIRST

This Insert contains Table 1 and Fig. 2 for Question 1 and Fig. 4, Table 2 and Fig. 8 for Question 2.

The Insert is **not** required by the Examiner.

Table 1 for Question 1

Traffic survey results

Table 1 for Question 1 Traffic survey results number of vehicles counted in 10 minute period total number of vehicles tot										
	*i	number of vehicles counted in 10 minute period 08:00 12:30 17:00					total number of vehicles		G.COM	
survey	time	into	out of	into	out of	into	out of	into	out of	13
site	location	centre of town	centre of town	centre of town	centre of town	centre of town	centre of town	centre of town	centre of town	
1	Independence way	40	20	28	26	15	50	83	96	
2	Parkway	50	18	40	41	38	60	128	119	
3	Kingsway Road	105	97	82	78	60	112	247	287	
4	Station Road	76	50	44	35	40	90	160	175	

Fig. 2 for Question 1

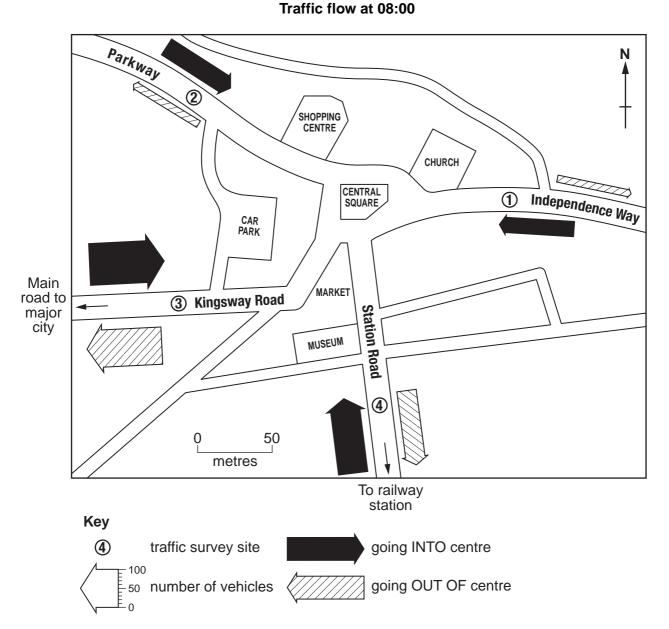
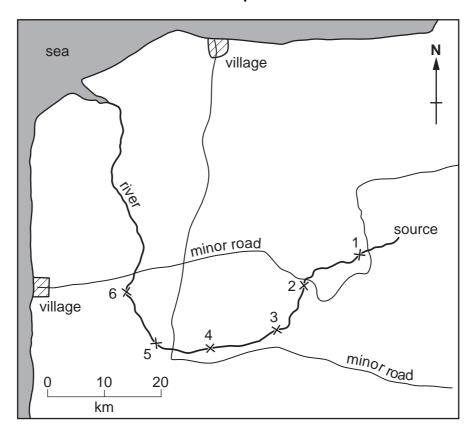


Fig. 4 for Question 2

Sketch map of river



Key

×1 river sampling sites


Table 2 for Question 2

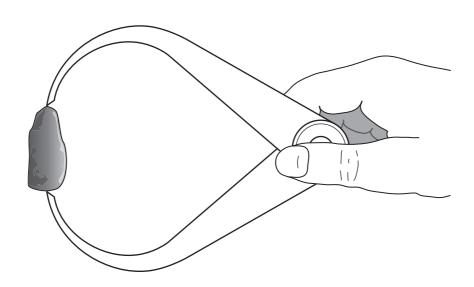
Results at sampling sites

		Hypothesis 1	Hypothesis 2			
sampling site	distance from source (km)	velocity (metres per second)	average length of long axis (cm)	average score of roundness		
1	4	0.50	19	2		
2	13	0.60	15	2		
3	24	0.52	14	4		
4	33	0.68	10	3		
5	43	0.70	11	5		
6	53	0.75	6	5		

Fig. 8 for Question 2

Equipment used to test Hypothesis 2





Roundness index chart

Shape	Charles of the Charle	(Carry			(i)	
Score	0	1 2 3		4	5	
Description	very angular	angular	a little angular	a little rounded	rounded	very rounded