

# **Cambridge International Examinations**

Cambridge International General Certificate of Secondary Education

GEOGRAPHY 0460/12

Paper 1 October/November 2015


**INSERT** 

1 hour 45 minutes

#### **READ THESE INSTRUCTIONS FIRST**

The Insert contains Photograph A for Question 2, Photograph B for Question 4, Photographs C, D and E for Question 5 and Figs 8A and 8B for Question 5, and Fig. 10 for Question 6.

This Insert is **not** required by the Examiner.



The syllabus is approved for use in England, Wales and Northern Ireland as a Cambridge International Level 1/Level 2 Certificate.



© UCLES 2015


















Fig. 8A for Question 5

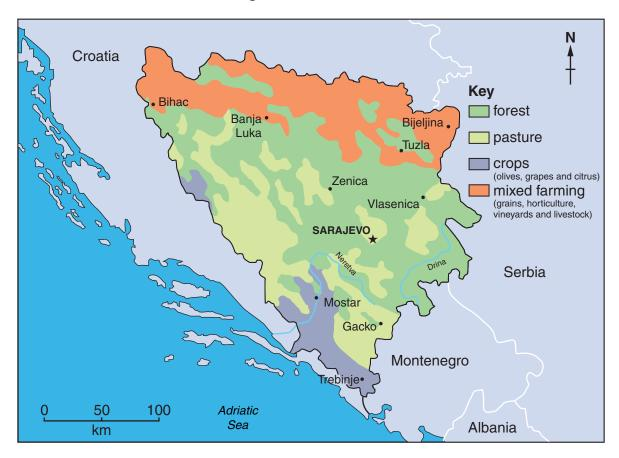


Fig. 8B for Question 5

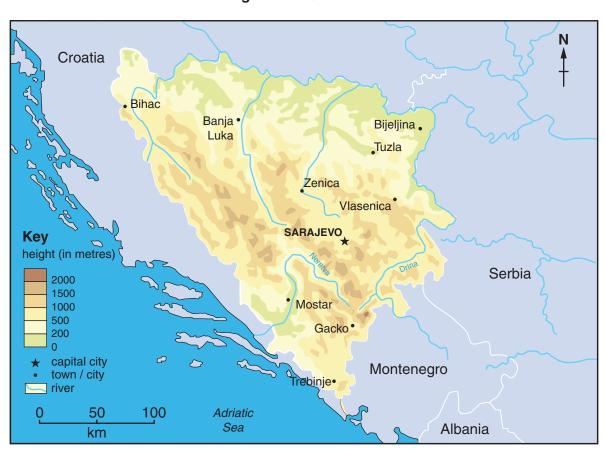
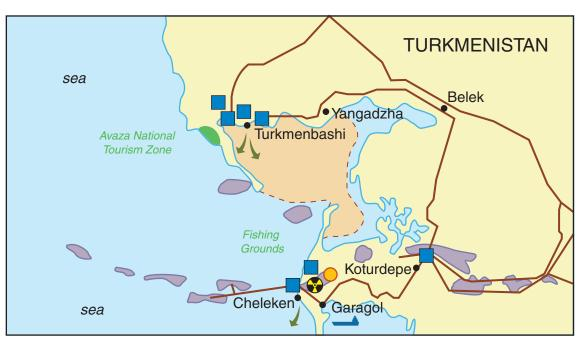


Fig. 10 for Question 6



#### Key

oil and gas fields

— main pipelines

tanker terminal

### Industry and waste

radioactive waste site

o industrial waste site

main industrial infrastructure

untreated sewage

## Environmental hotspots

environmentally sensitive areas

Permission to reproduce items where third-party owned material protected by copyright is included has been sought and cleared where possible. Every reasonable effort has been made by the publisher (UCLES) to trace copyright holders, but if any items requiring clearance have unwittingly been included, the publisher will be pleased to make amends at the earliest possible opportunity.

To avoid the issue of disclosure of answer-related information to candidates, all copyright acknowledgements are reproduced online in the Cambridge International Examinations Copyright Acknowledgements Booklet. This is produced for each series of examinations and is freely available to download at www.cie.org.uk after the live examination series.

Cambridge International Examinations is part of the Cambridge Assessment Group. Cambridge Assessment is the brand name of University of Cambridge Local Examinations Syndicate (UCLES), which is itself a department of the University of Cambridge.